## UC Merced Journal of California and Great Basin Anthropology

### Title

Radiocarbon Dates for the Pauma Complex Component at the Pankey Site, Northern San Diego County, California

**Permalink** https://escholarship.org/uc/item/9kc266rg

**Journal** Journal of California and Great Basin Anthropology, 7(2)

**ISSN** 0191-3557

### Authors

True, D. L. Pankey, R.

### **Publication Date**

1985-07-01

Peer reviewed

# REPORTS

## Radiocarbon Dates for the Pauma Complex Component at the Pankey Site, Northern San Diego County, California

D. L. TRUE R. PANKEY

Recently determined radiocarbon dates for an archaeological component believed to reflect an Early Milling Stone occupancy in southern California provide chronological support for the recognition of La Jolla-like cultural traits in interior San Diego County. The three dates were obtained on bone and shell samples recovered from a test excavation pit (No. 3) at the Pankey site (CA-SDI-682) during investigations conducted by the authors in 1960-1962 under the auspices of the University of California, Los Angeles.1 The site is located on the San Luis Rev River between the modern towns of Bonsall and Pala (Fig. 1). Though limited, the chronological data suggest that a burial approximately 3,000 radiocarbon years old was placed in deposits containing cultural remains some 5,000 to 6,000 radiocarbon years old.

Although alternative perspectives remain to be fully explored, archaeologists working in the region have generally assumed that the lowermost cultural deposits uncovered at CA-

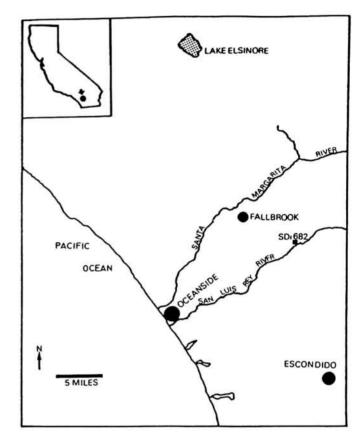


Fig. 1. Map of general study area, showing location of CA-SDI-682 (black square).

SDI-682 are representative of the Pauma Complex and that, if known, their ages would serve as a basis for estimating the overall time depth of the complex. Descriptions of Pauma Complex materials are included in True (1958, 1980); Warren, True, and Eudey (1961); Cook (1977); and True and Beemer (1982). A proposed historical relationship between the complex and succeeding regional occupational phases (subsumed under the label San Luis Rey [cf. Meighan 1954; True 1966, n.d.; True, Meighan, and Crew 1974;

D. L. True, Dept. of Anthropology, Univ. of California, Davis, CA 95616; R. Pankey, 5328 Highway 76, Bonsall, CA 92003.




Fig. 2. A generalized schematic indicating proposed historical relationship between the Pauma Complex (early) and San Luis Rey (late) occupations. "Generalized" San Luis Rey is a hypothetical category referring to a period of time that *alternatively* may represent either a late development out of the Pauma Complex or evidence of an early Shoshonean (Takic) presence.

True and Waugh 1981, 1982; Oxendine 1983]) is shown schematically in Figure 2. Chronological characterization of the CA-SDI-682 deposits would also help in addressing the issue of whether there is a direct, geographic relationship between the Pauma Complex and archaeological manifestations along the coast traditionally identified as La Jolla (cf. Rogers 1929, 1938, 1945; Harding 1951; Moriarty, Shumway, and Warren 1959; Shumway, Hubbs, and Moriarty 1961; Crabtree, Warren, and True 1963; Davis 1976; Kaldenberg 1982).

The potential temporal significance of the Pankey site deposits became evident during the fieldwork when a millingstone-dominated

artifactual inventory characterized the lower cultural strata. This suggested that some of the previously reported, exclusively surficial, Milling Stone (cf. Wallace 1955) assemblages in the region represented an earlier occupational pattern and not a specialized tool-kit of later San Luis Rev subsistence-settlement technology. Moreover, a basin metate found inverted over poorly preserved human skeletal remains in the subject test pit indicated similarities to La Jolla burial practices identified on the coast (Rogers 1945: 172; Moriarty, Shumway, and Warren 1959: 209). Consequently, the Pauma Complex (at least in part) appeared to relate to an inland expression of the La Jolla cultural pattern and, by extension, comparable millingstone-centered assemblages in the interior could have a temporal duration somewhat commensurate with that documented for the coast (cf. Crabtree, Warren, and True 1963: 327-328; Warren 1964: 264; Bright 1965: 370).

Despite the fact that Pauma Complex - La Jolla geographic (i.e., functional) ties seemed likely, the lack of absolute chronological data from inland northern San Diego County made it difficult to demonstrate convincingly such a connection. The analytical situation has since been further complicated by recent findings supporting a much later temporal placement of interior Milling Stone components. While aspects of these coastal-interior relationships will be more thoroughly examined in a paper currently in preparation (by the senior author, with M. E. Basgall), the interpretive framework developed in relation to the Crowder Canyon Complex (Basgall and True 1985: 10.1-10.3) is here considered a useful, if only preliminary, statement of the essential research issue. Basically, the issue involves the reasonable assumption that a millingstonebased subsistence technology (which survived into the historic era) was in place in several interior regions by ca. 2,500-2,000 B.P. - a reconstruction inconsistent with the previous

Laboratory Number	Sample Number	Radiocarbon Years B.P.	Material	Provenience
Beta-13038	Pankey No. 2	$3,010 \pm 80*$	Bone	Test Pit 3, 60-66 in.
Beta-12765	Pankey No. 1	5,530 ± 100**	Chione	Test Pit 3, 60-72 in.
Beta-13717	Pankey No. 3	$5,620 \pm 80 / 6,050 \pm 80$	Pecten	Test Pit 3, 60-72 in.

 Table 1

 RADIOCARBON DATES FROM THE PANKEY SITE (CA-SDI-682)

\*adjusted for <sup>13</sup>C \*\*not adjusted for <sup>13</sup>C

242

explanation that comparable archaeological indications in inland northern San Diego County were both temporally and functionally associated with the coastal La Jolla (or Encinitas Tradition [Warren 1968]) pattern dating as early as 7,000 B.P.

With the advent of accelerator radiocarbon dating technology, which permits the assay of samples previously considered too small for processing, the possibility of dating the human bone from CA-SDI-682 was revived. It was assumed that with this determination as an anchor point, useful comparative dates might also be obtained for marine shell recovered from the same depth as and slightly below the inverted metate. Figure 3 shows the stratigraphic positions in Test Pit 3 of the bone and shell relative to the metate and the surface of the site. The radiocarbon dates are presented in Table 1.

Based on the chronological data arrayed in Table 1, it is proposed that the burial was intrusive into a cultural deposit ca. 5,000 to 6,000 years old. Although not common, unmodified shell was found in a quantity sufficient to indicate use of marine resources as a minor aspect of the subsistence adaptation. This would appear to support the notion of at least some sort of coastal affiliation for the inland millingstone-based occupancy, and reinforces the *possibility* that early expressions of the Pauma Complex represent seasonal use of interior areas by coastal (La Jolla) populations. Obviously, a single, dated test-

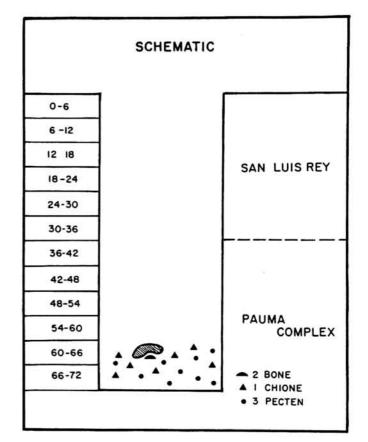


Fig. 3. Generalized stratigraphic relationship between Pauma Complex and San Luis Rey components at the Pankey site (CA-SDI-682) and relative locations of materials used to obtain radiocarbon dates (Table 1). Numbers in column on left indicate six-inch excavation levels. Enclosed area of diagonal lines represents position of inverted basin metate mentioned in text.

excavation unit does not make a settlement pattern, but the age of the lower cultural deposit at CA-SDI-682 certainly overlaps with the La Jolla sequence and the presence of marine shell is suggestive of *some kind* of coastal-interior relationship. Additional details relating to the artifacts and faunal remains found in the test unit will be included in a pending monograph (by the authors, with C. N. Warren) on the 1960-1962 investigations.

#### NOTE

1. The development of this brief note was supported in part by a Faculty Research Grant, University of California, Davis. This assistance is greatly appreciated. C. N. Warren assisted in the excavation of the test unit in 1960, and we thank him for picking a good place to dig. We are also grateful for the thoughtful comments of the not very anonymous *Journal* reviewers.

#### REFERENCES

- Basgall, Mark E., and D. L. True
- 1985 Archaeological Investigations in Crowder Canyon, 2973-1984: Excavations at Sites SBr-421 B, SBr-421 C, SBr-421 D, and SBr-713. Report on file at the California Department of Transportation, Sacramento.
- Bright, Marcia
  - 1965 California Radiocarbon Dates. Los Angeles: University of California Archaeological Survey Annual Report 1964 - 1965: 367-380.
- Cook, Roger
  - 1977 Preliminary Report on Archaeological Test Excavations at Ca-SDi-4558, 4562, and 4562A. Report on file at the California Department of Transportation, Sacramento.

Crabtree, R. H., C. N. Warren, and D. L. True

1963 Archaeological Investigations at Batiquitos Lagoon, San Diego County, California. Los Angeles: University of California Archaeological Survey Annual Report 1962 - 1963: 319-370.

Davis, Emma Lou

1976 Two Dated La Jollan Burials and Their Place in California Prehistory: A Review. Pacific Coast Archaeological Society Quarterly 12(4): 1-44.

Harding, Mabel

1951 The La Jolla Culture. San Diego: El Museo 1(1).

Kaldenberg, Russell

- 1982 Rancho Park North. El Centro: Imperial Valley College Museum Society Occasional Papers No. 6.
- Meighan, C. W.
  - 1954 A Late Complex in Southern California Prehistory. Southwestern Journal of Anthropology 10: 215-227.

Moriarty, J. R., G. Shumway, and C. N. Warren

1959 Scripps Estate Site (SDi-525): A Preliminary Report on an Early Site on the San Diego Coast. Los Angeles: University of California Archaeological Survey Annual Report 1958 -1959: 187-216.

Oxendine, Joan

1983 The Luiseño Village During the Late Prehistoric Era. Ph.D. dissertation, University of California, Riverside.

Rogers, M. J.

- 1929 Stone Art of the San Dieguito Plateau. American Anthropologist 31: 454-467.
- 1938 Archaeological and Geological Investigations of the Cultural Levels in an Old Channel of the San Dieguito Valley. Carnegie Institute of Washington Yearbook 37: 344-345.
- 1945 An Outline of Yuman Prehistory. Southwestern Journal of Anthropology 1: 167-198.

Shumway, George, C. Hubbs, and J. R. Moriarty

1961 Scripps Estate Site, San Diego, California: A La Jolla Site dated 5460 to 7370 Years Before the Present. New York Academy of Sciences Annals 93(3): 37-132.

True, D. L.

- n.d. Molpa, A Late Prehistoric Site in Northern San Diego County: The San Luis Rey Complex, 1983. Salinas: Coyote Press Archives of California Prehistory (in press).
- 1958 An Early Gathering Complex in San Diego County, California. American Antiquity 23: 255-263.
- 1966 Archaeological Differentiation of Shoshonean and Yuman Speaking Groups in Southern California. Ph.D. dissertation, University of California, Los Angeles.
- 1980 The Pauma Complex in Northern San Diego County: 1978. Journal of New World Archaeology 3(4): 1-39.

#### True, D. L., and Eleanor Beemer

- 1982 Two Milling Stone Inventories from Northern San Diego County, California. Journal of California and Great Basin Anthropology 4(2): 232-261.
- True, D. L., C. W. Meighan, and Harvey Crew
  - 1974 Archaeological Investigations at Molpa, San Diego County, California. University of California Publications in Anthropology Vol. 11.
- True, D. L., and Georgie Waugh
  - 1981 Archaeological Investigations in Northern San Diego County: Frey Creek. Journal of California and Great Basin Anthropology 3(1): 84-115.
  - 1982 Proposed Settlement Shifts During San Luis Rey Times, Northern San Diego County, California. Journal of California and Great Basin Anthropology 4(1): 34-54.
- Wallace, William J.
  - 1955 A Suggested Chronology for Southern California Coastal Archaeology. Southwestern Journal of Anthropology 11: 214-230.
- Warren, Claude N.
  - 1964 Culture Change and Continuity on the San Diego Coast. Ph.D. dissertation, University of California, Los Angeles.
  - 1968 Cultural Tradition and Ecological Adaptation on the Southern California Coast. Eastern New Mexico University Contributions in Anthropology 1(3): 1-14.
- Warren, C. N., D. L. True, and Ardith Eudey
  - 1961 Early Gathering Complexes of Western San Diego County: Results and Interpretations of an Archaeological Survey. Los Angeles: University of California Archaeological Survey Annual Report 1960 - 1961: 1-106.



## Fremont Irrigation: Evidence from Gooseberry Valley, Central Utah

#### DUNCAN METCALFE LISA V. LARRABEE

Most Great Basin archaeologists appear to agree that the Fremont horticulturalists probably practiced some form of irrigation to raise their crops. In the past, when explicitly discussed, the argument has been based on three lines of indirect or unsubstantiated evidence. First, most areas where the Fremont are known to have grown crops presently receive insufficient rainfall for dry farming, and the same was probably true during Fremont times (e.g., Aikens 1967; Berry 1972; Lohse 1980). Second, the Fremont appear to have selectively settled in locations where natural runoff was available for providing additional moisture for their fields (e.g., Jennings and Sammons-Lohse 1981; Lohse 1980). Third, a number of authors have been told by local residents that, at the time of white settlement, the remains of prehistoric ditches were visible (Reagan 1930; Morss 1931; Gunnerson 1957; Lohse 1980). To date, however, no substantiating archaeological evidence for Fremont irrigation has been presented.

This paper reports the discovery and subsequent investigation of a buried channel in the alluvial flood plain of Gooseberry Valley in central Utah. The channel is located immediately east of Nawthis Village, a large Fremont habitation site which has been the focus of the University of Utah Archaeological Field School since 1978 (Jennings 1978; Metcalfe and O'Connell 1979; Jones and

Duncan Metcalfe, Dept. of Anthropology, Univ. of Utah, Salt Lake City, UT 84112; Lisa V. Larrabee, EMC Planning Group, Inc., Monterey, CA 93942.